

Fresno Local Agency Formation Commission Change of Organization/Reorganization Application

Not for use with update/revision to sphere of influence, city incorporation, or district formation.

Contact LAFCo staff for details.

Type of local agend	cy: (check one)			
☐ City / ☐ Spe	ecial District / \square Other			
Requested Commis	ssion action: (check <i>all</i> that a	apply)		
\square Annexation	of territory to a local agency	У		
☐ Detachment	of territory from local ager	псу		
☐ Other		(describe in detail in ap	pplication)	
\square Request to	extend services outside city	/ limit (or special district :	service area) or sphei	re of influence
(complete first	page of this application only	ı; refer to extension of ser	vices worksheet at	
G:\LAFCo Proje	cts\Districts\56133 generic\	Fresno LAFCo Extension o	f Service Worksheet 0	72415.docx)
Application by (che	eck one): \square City/District Res	solution \square Landowner/Re	gistered Voter Petitio	on
Name of Proposal:	(Name to match the title of	map and legal description	າ)	
	address of officers or pers nd the Executive Officer's R Mailing Address		in number, who are	to receive the
This application an my knowledge.	d attached documents are c	complete and are in all res	pects true and correc	t to the best of
Ley	June			
Signature of Chief	Petitioner, Proponent, or		Date	
Local Agency Repre	esentative			
Print name:		Title:		
Address:				
Phone:	Fax:	Email:		

Note: Per the City/County Memoranda of Understanding, if this is an application for annexation to a city. A city shall, at least thirty days prior to filing any annexation proposal with the Fresno Local Agency Formation Commission, notify the County of its intention to file such proposal and the date upon which city expects

such proposal to be filed. The County's affirmative response to the Notice of Intent is an essential part of a complete application to LAFCo.

1. PROPOSAL INFORMATION

	ory (attach additional sheets as necessary): Mailing Address
Number of registered voters in affects	ed territory: ounty Elections Department attached?
Number of residents in affected territ	ory:
Number of landowners in affected ter	ritory:
Current population estimate in affects	ed territory:
Estimate of future population in affect	ted territory:
Total current assessed value of affects	ed territory: \$
Existing land use(s) of affected territo	ry:
Describe the land uses surrounding industrial, open space, etc.).	the proposal territory (e.g., residential, commercial, agricultural
	East:
	ected territory:
city deficial plan designation(s) of an	cetcu territory.
Proposed zoning designation(s) of affe	ected territory:
Acreage of proposal, including full uni	ncorporated public rights-of-way:
	number including "S," "T," "U," etc.; note if parcel(s) includes a "LCC"

Has mailed notice been sent to each affected agency, the county committee on school district organization, and each school superintendent whose school district overlies the affected territory in accordance with Gov. Code Sec. 56658(b)(1)? Note: If notice has been sent, application processing may be expedited by approximately 20 days. \square Yes (attach notice, affidavit of service and mailing list) / No \square
Is any of the affected territory subject to an agricultural preserve or under Land Conservation Contract? \Box Yes / No \Box
If yes, has a notice of non-renewal been filed for the affected territory? \Box Yes (attach proof) / No \Box
Did the affected city adopt a resolution protesting the Land Conservation Contract when it was approved? \Box Yes (attach copy of resolution) / No \Box
If submitting an application by resolution: does the City/District's resolution of initiation include a statement that the city intends to either succeed or not to succeed to the contract? Yes \Box (attach proof) / No \Box
\Box If application by resolution: attach certified copy of prezoning ordinance approved by City Council, aged no more than 12 months from date of this application. N/A \Box
\Box Attach evidence that a Right-to-Farm covenant has or will be made a requirement by the lead agency prior to consideration by the commission. N/A \Box
\square Attach Service Plan Work Sheet required by GC sec. 56653) N/A \square : not needed if your city has submitted a Master Service Plan that has been adopted in the last 12 months.
\Box Attach statement from the retail water purveyor that affirms that water supplies will be adequate and available for the proposal's domestic and fire flow needs.
Attach the following maps necessary to this application: Legal description and map (FYI: will be verified by County Assessor staff) Location map Vicinity map
□ Water and sewer maps (□N/A if included in service plan)□ (Pre)Zoning Map

2. CITY PLANNING APPLICATION/ENTITLEMENT MATRIX:

			Ordinance bill/		
Type of approval or permit	File no.	Approval date	Resolution attached?		
Tentative Subdivision			☐ Yes / ☐ No / ☐ N/A		
Мар					
Tentative Parcel Map			☐ Yes / ☐ No / ☐ N/A		
Major Use Permit			☐ Yes / ☐ No / ☐ N/A		
City/County General			☐ Yes / ☐ No / ☐ N/A		
Plan Amendment					
City Prezoning			☐ Yes / ☐ No / ☐ N/A		
County Rezone			☐ Yes / ☐ No / ☐ N/A		
(Other)			☐ Yes / ☐ No / ☐ N/A		
3. ENVIRONMENTAL ASSESSMENT OF THE PROPOSAL					
What local agency is the "lead	a agency under CEQ	ta for this proposal?			
If local agency is lead agency	the following docum	ents <u>must be attached</u> for a	complete application:		
☐ A stamped/certified copy of	of the Notice of Exem	ption or Determination filed	with the County Clerk's office.		
\square Copy of Initial Study					
\Box A certified copy of the lead agency's resolution making the required environmental determination.					
☐ Copy of receipt for Fish an	d Game fees.				
What type of environmental of Categorically Exem Negative Declaration Finding of Conform EIR SCH # Use of Previous EIR	ption – Class on / Mitigated Negat nity with EIR SCH #	ive Declaration			

Revised December 27, 2017 Revised October 19, 2018 Revised June 14, 2023

	4. APPLICATION QUESTIONNAIRE
	ere there is insufficient space for the requested information, please attach a separate sheet with ponses corresponding to the numbered questions.
1.	Describe to the best of your knowledge what actions are requested by the resolution or petition (i.e. annexation, detachment, SOI revision).
2.	State the reasons for this change, and why the change is proposed at this time.
3.	Describe in detail any added service and greater frequency or range of services to be provided to residents living in the proposal area. (N/A if included in service plan)
4.	Describe proposed development: its location and acreage, the types of uses and number of residential units and/or commercial square footage.
5.	How will the proposal assist city or county to achieve its fair share of regional housing needs as determined by its current General Plan Housing Element?
6.	Describe whether affected agencies (those agencies whose boundaries are being changed) have existing bonded debt?
7.	Will the proposal area be liable for payment of its share of this existing debt? If yes, how will this indebtedness be repaid (property taxes, assessments, water sales, etc.?)
Rev	ised December 27, 2017

 \Box If relying on an EIR, include one copy of draft and final EIR on USB flash drive and one copy of the lead agency's resolution listing significant impacts, mitigation measures, and statement

of overriding considerations.

8.	Please describe consistency with City and County General, Specific and Community Plans within the affected territory.
9.	Will there be any costs or other changes affecting residents or landowners within the affected territory?
10.	Describe the use of developed property within the proposal territory, including details about existing structures. Describe anticipated development of vacant property, including types of buildings, number of units, supporting facilities, etc., and when development is scheduled to occur.
11.	Please provide any additional information that may be relevant to this proposal.
5.	DISADVANTAGED UNINCORPORATED COMMUNITIES (Fresno LAFCo Policy 106)
Uning	cant is responsible for assessing whether the proposal triggers the Fresno LAFCo Disadvantaged corporated Communities policy. (see www.fresnolafco.org / Disadvantaged Unincorporated munities)
is def the st	no LAFCO policies include consideration of disadvantaged unincorporated communities (DUCs). A DUC fined as an inhabited territory with an annual median household income that is less than 80 percent of tatewide annual median household income and has at least 15 dwelling units at a density not less than unit per acre.
1.	Based on the above definition are there any disadvantaged unincorporated communities within 300 feet of the proposed annexation? \Box Yes / No \Box
	If there is a DUC, where is it located in relationship to the proposed reorganization?
	Has an application for the DUC been submitted to LAFCo in the last five (5) years? \Box Yes / \Box No ed October 19, 2018

into the city? (attach notice, affidavit of service	and mailing list) \square Yes/ \square No
6. MUNICIPAL SERVICE INFORMATION Existing:	Proposed Change:
_	,
Domestic Water	
Sewer Collection	
Solid Waste Collection	
Street Lighting	
Parks and Recreation	
Fire Protection	
Police	
Storm Drainage	

Has a survey been conducted in both English and Spanish to determine support of annexing the DUC

7. PROPERTY-OWNER CONSENT FORM FOR INCLUSION OF PROPERTY

Note: The legal description of the territory proposed for change of organization or reorganization must be attached at the time consent is signed. Each individual listed as a landowner must sign for the subject parcel(s). A current Assessor Parcel Number (APN) that may be obtained from your tax statement is sufficient to describe the property location.

Attach additional sheets if necessary (Land Owner Consent Form)

8. APPLICANT FINANCIAL DISCLOSURE FORM INFORMATION SHEET

Pursuant to Government Code Section 84308 (the Levine Act), the Applicant Financial Disclosure Form must be completed by applicants for, or persons who are the subject of, any proceeding pending before the Fresno Local Agency Formation Commission ("Fresno LAFCo"). A public agency applicant is not required to complete this form; however, any agent and/or person having a financial interest in the outcome must submit the form. The completed Applicant Financial Disclosure Form, with original signatures, must be filed with your application.

- 1. If you are an applicant for, or the subject of, any application or proceeding pending before Fresno LAFCO, you are prohibited from making a campaign contribution of more than \$250.00 to any commissioner or alternate commissioner during the time the application or proceeding is before Fresno LAFCO and for twelve (12) months after a final decision is rendered by Fresno LAFCO. In addition, no commissioner or alternate commissioner may solicit, accept, or direct a contribution of more than \$250.00 from you during this period. These prohibitions also apply to your agents and/or lobbyists/active participants. If you are a closely held corporation, this prohibition applies to your majority shareholder as well.
- 2. You must file the attached form, disclosing whether you or your agent(s) have contributed more than \$250.00, in the aggregate, to any commissioner or alternate commissioner during the twelve (12) months preceding the filing of the application.
- 3. If you or your agent have made a contribution to any commissioner or alternate commissioner during the twelve (12) months preceding the decision on the application or proceeding, that commissioner must disqualify himself or herself from the decision. However, disqualification is not required if the commissioner or alternate commissioner returns the campaign contribution within thirty (30) days of learning about both the contribution and the proceedings.

Definition of Terms

- 1. A proceeding involving a "license, permit or other entitlement for use" includes all business, professional, trade and land use licenses and permits, and all other entitlements for use, including all entitlements of land use, all contracts (other than competitively bid, labor or personal employment contracts) and all franchises.
- 2. Your "agent" is someone who represents you in connection with a proceeding involving a license, permit, or other entitlement for use. If an individual acting as an agent is also acting in his or her capacity as an employee or member of a law, architectural, engineering, consulting firm, or similar business entity, both the business entity and the individual are "agents."
- 3. A "participant" means any person who is not a party but who actively supports or opposes a particular decision in a proceeding involving a license, permit, or other entitlement for use and who has a financial interest in the decision. A person actively supports or opposes a particular decision in a proceeding if that person lobbies in person the officers or employees of the agency, testifies in person before the agency, or otherwise acts to influence officers of the agency.
- 4. To determine whether a campaign contribution of greater than \$250.00 has been made, campaign contributions made by you within the preceding twelve (12) months must be aggregated with those made by your agents within the preceding twelve (12) months. Campaign contributions made to different commissioners or their alternates are not aggregated.

This notice summarizes the major requirements of Government Code Section 84308 of the Political Reform Act (the Levine Act) and California Code of Regulations, title 2, Sections 18438.1 – 18438.8. For more information, contact Fresno LAFCO staff at (559) 600-0404 or the Fair Political Practices Commission, 428 J Street, Suite 800, Sacramento, CA 95814, (916) 322-5901.

9. APPLICANT FINANCIAL DISCLOSURE FORM

Designated little of Proposal:	
Party's Name:	
Party's Full Address:	
No	Yes
I certify that contributions totaling more than \$250.00 HAVE NOT BEEN MADE to any commissioners, alternate commissioners, or candidates within the 12 months preceding the filing of this application.	I certify that contributions totaling more than \$250.00 <u>HAVE BEEN MADE</u> , within the 12 months preceding the filing of this application, to a commissioner, alternate commissioner, or candidate, as indicated below.
Name	Name
Date	Date

If you completed the "Yes" box above, please provide information as indicated below. Names of current Fresno LAFCo commissioners and alternate commissioners are provided for reference. Use additional sheets if necessary.

To whom was	Contributor Name	Contribution	Contribution Amount
Contribution made?	(if other than applicant)	Date	

Commissioners

Gary Yep, Chair, City Representative, City of Kerman Buddy Mendes, Chair Pro-Tem, County Representative, District 4 Daniel Parra, City Representative, City of Fowler Nathan Magsig, County Representative, District 5 Mario Santoyo, Public Member Michael Lopez, Alternate Public Member Scott Robertson, Alternate City Member, City of Selma

10. LEGAL INDEMNIFICATION

Should the Fresno Local Agency Formation Commission ("Fresno LAFCo") be named as a party in any litigation (including a "validation" action under CCP sec. 860 *et seq.*) or administrative proceeding in connection with the Applicant's proposal, Applicant agrees to indemnify, hold harmless, and promptly reimburse Fresno LAFCo for:

- 1) All reasonable expenses and attorney's fees in connection with the defense of Fresno LAFCo; and
- 2) Any damages, penalties, fines or other costs imposed upon or incurred by Fresno LAFCo, its agents, officers, attorneys, and employees from any claim, action, or proceeding brought against any of them, the purpose of which is to attack, set aside, void, or annul the approval of this application *or* adoption of the environmental document, which accompanies it. The Fresno LAFCo Executive Officer may require a deposit of funds sufficient to cover estimated expenses of the litigation. Applicant agrees that Fresno LAFCo shall have the right to appoint its own counsel to defend it and conduct its own defense in the manner it deems in its best interest, and that such actions shall not relieve or limit Applicant's obligations to indemnify and reimburse defense costs.

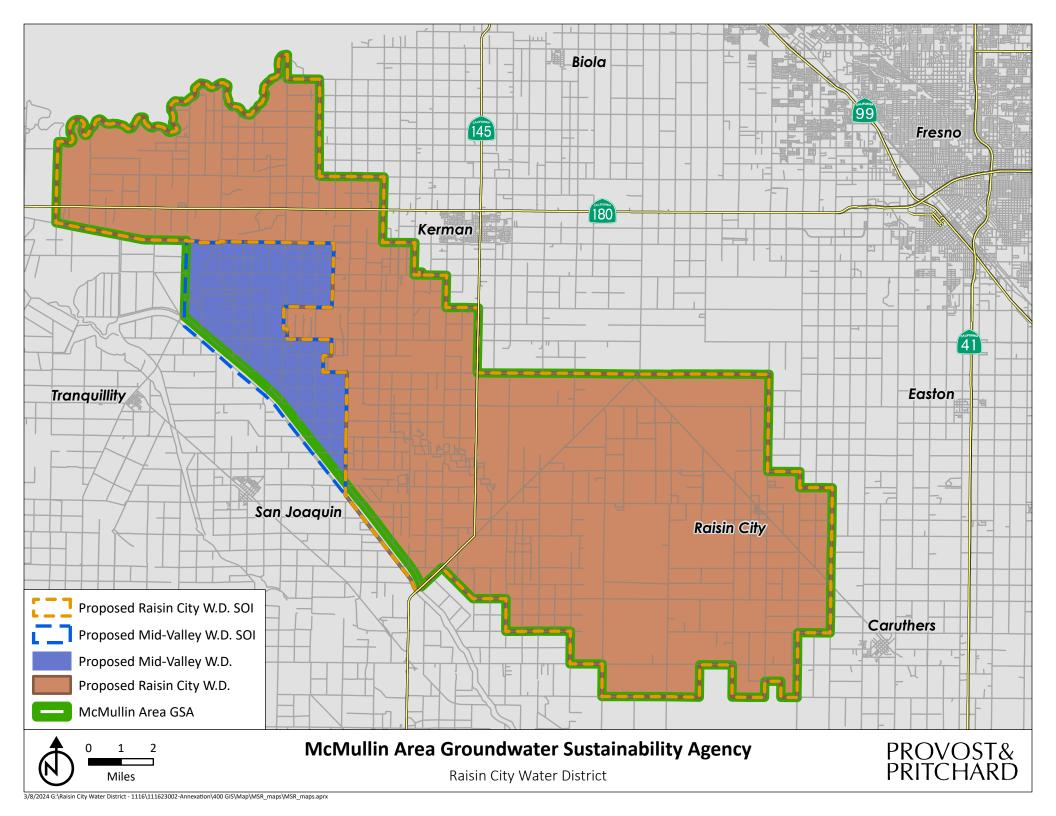
Applicant may be required by Fresno LAFCo to execute an additional indemnity agreement as a condition of approval for this application. Such an agreement in no way limits the effect of obligations provided for herein.

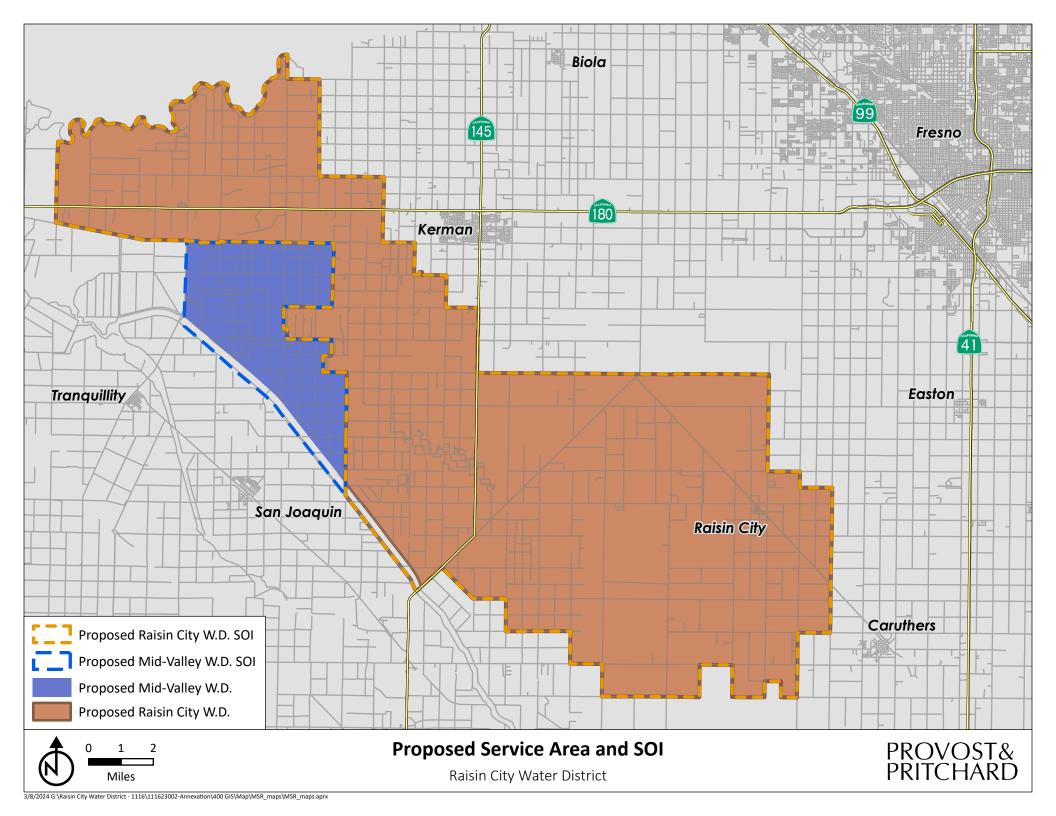
City/District/Application	-or-	Land Owner Petition Application
City/District Representative Signature		Land Owner Signature
Print Name		Print Name
 Date		 Date

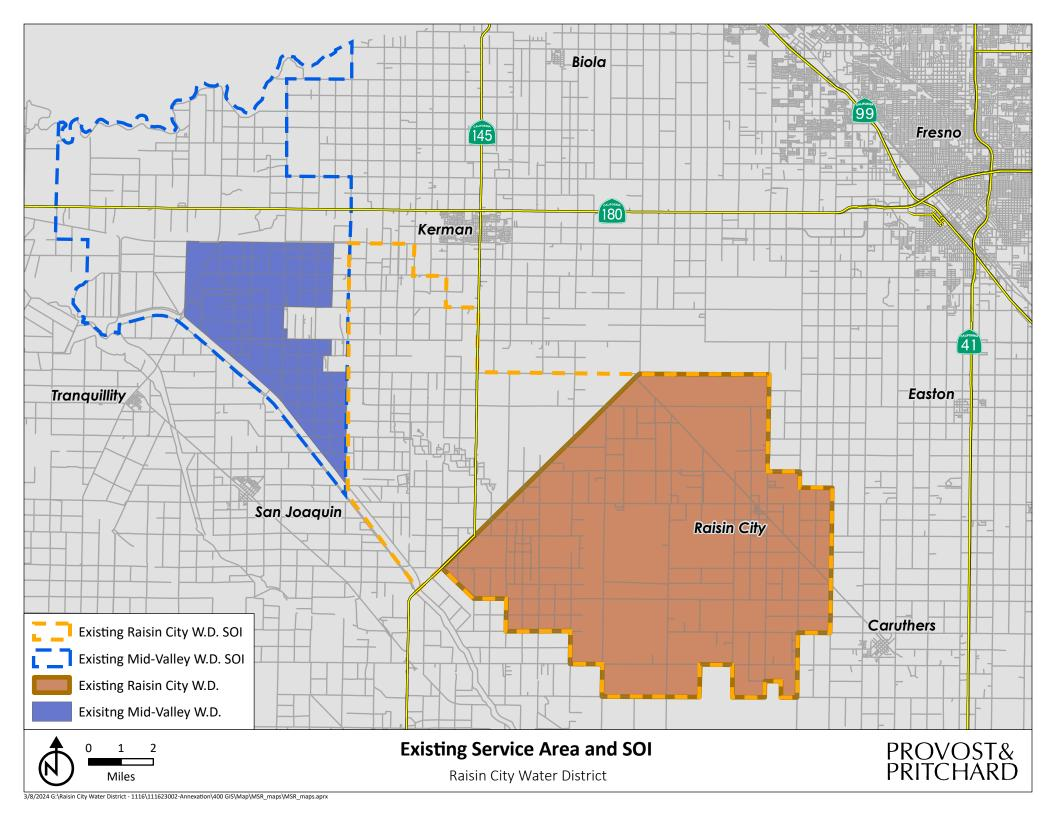
<u>Please attach Resolution of Application (Per GC Section 56654(a)) or Notice of Intent to circulate petition (per GC Section 56700.4(a))</u>

Please attach maps

- Map and legal description
- Location map
- Vicinity map
- Water and Sewer map
- Zoning map
- Tract map or site plan
- Tract map resolution (if applicable)
- Copy of tentative map satisfaction of County Code 17.04.100- Right-to Farm notice







Please attach CEQA documents (1 paper and 1 Electronic)

- Initial Study and either ND/MND or Draft and Final EIR
- If EIR, resolution(s) certifying EIR and adopting "Statement of Overriding Considerations"
- Copy of stamped Notice of Determination or Notice of Exemption
- Copy of paid Fish and Game fee receipt
- Other

		RECEIPT N	IUMI	BER:	
		E20241000	0093	1	
		A STATE OF THE PARTY OF THE PAR	and a south		JMBER (if applicable)
SEE INSTRUCTIONS ON REVERSE. TYPE OR PRINT CLEARLY.					, ,
LEAD AGENCY	LEAD AGENCY EMAIL			DATE	
RAISIN CITY WATER DISTRICT	-			04/05/2024	
COUNTY/STATE AGENCY OF FILING				DOCUMENT	NUMBER
FRESNO COUNTY				E202410000	093
PROJECT TITLE					
RAISIN CITY WATER DISTRICT REORGANIZATION PROJECT					
PROJECT APPLICANT NAME	PROJECT APPLICANT E	TAAA II		PHONE NUM	IDED
	PROJECT APPLICANT E	IVIAIL		Service Medical Control Contro	
RAISIN CITY WATER DISTRICT	CITY	CTATE		(559) 449-27 ZIP CODE	JU
PROJECT APPLICANT ADDRESS	CITY	STATE			
455 W FIR AVE	CLOVIS	CA		93611	
PROJECT APPLICANT (Check appropriate box) Local Public Agency School District	Cther Special District	☐ Stat	e Ag	ency	Private Entity
CHECK APPLICABLE FEES:			_		0.00
Environmental Impact Report (EIR)		\$4,051.25	\$ _		0.00
Mitigated/Negative Declaration (MND)(ND)	disastly to CDEM	\$2,916.75	\$ _		0.00
Certified Regulatory Program (CRP) document - payment due	directly to CDFVV	\$1,377.25	\$_		0.00
Exempt from fee					
Notice of Exemption (attach)					
CDFW No Effect Determination (attach)					
Fee previously paid (attach previously issued cash receipt cop	w)				
The provided year (attack) provided y issued each receipt cop					
Water Right Application or Petition Fee (State Water Resource	es Control Board only)	\$850.00	\$		0.00
X County documentary handling fee		\$50.00	\$		50.00
X Other CATEGORICAL EXEMPTION			\$		0.00
PAYMENT METHOD:			,		
Cash X Credit Check Other	TOTAL I	RECEIVED	\$_		50.00
SIGNATURE AGEN	NCY OF FILING PRINTED N	AME AND TIT	LE	7	-
	ca Munoz Deputy Clerk				

County of Fresno Clerk's Office James A. Kus

Elections Department (559) 600-8683

Clerk Services Department (559) 600-2575

Finalization 2024006366

4/5/2024 03:46 PM

CCR571949

jmunoz

Description	Fee
EIR Administrative Fee	
Time Recorded: 3:46 PM	
Recording Fee:	\$50.00
Total Amount Due	\$50.00
Total Paid	
Credit Card #267791052	\$50.00
Amount Due	\$0.00

E202410000093

THANK YOU PLEASE KEEP FOR REFERENCE

Not	ice of Exem	ption 🖯	202416	000093		Арр	endix E	
То:	Office of Planning and Research P.O. Box 3044, Room 113 Sacramento, CA 95812-3044 County Clerk County of: Fresno 2221 Kern Street Fresno, CA 93721 ect Title: Raisin City Water		45	m: (Public Agency): 55 W. Fir Avenu lovis, CA 93611	Raisin City e	Water D	istrict	
Proie			District Reo	rganization Pro	(Address)	APR 0.5	2024	
Project Applicant: Raisin City Water District								
Project Location - Specific: The Project is located in Fresno County and covers approximately 120,635 acres. The Project area is generally bounded by the San Joaquin River to the north, Kerman, Easton, and Caruthers to the east, Conejo Avenue to the south, and Tranquility and San Joaquin to the west.								
Project Location - City: Unincorporated Project Location - County: Fresno								
Desc	ription of Nature,	Purpose and Ben	eficiaries of P		,			
The Project consists of a request to Fresno LAFCo to expand the RCWD SOI by 40,510 acres and its service area by 68,916 acres. The Project would make the RCWD SOI and service area coterminous with the McMullin Area Groundwater Sustainability Agency boundary. This would allow the annexed land to receive services from RCWD. RCWD currently provides its landowners with representation, advocacy and information services regarding Statewide water policy, water rights, new State legislation, and other issues affecting local agricultural irrigation.								
Name	e of Public Agency	Approving Proje	ect: Raisin C	City Water Distri	ct			
Name of Person or Agency Carrying Out Project: Raisin City Water District								
Exem	Declared Eme Emergency Pr Categorical Ex	c one): c. 21080(b)(1); 19 rgency (Sec. 210 oject (Sec. 21080 remption. State ty nptions. State co	80(b)(3); 1526 0(b)(4); 15269(pe and section	b)(c));	tion of Existing Facilities	and Lots for Exem	pt Facilities	
Reas	ons why project is	exempt:						
The Project consists solely of modification of the RCWD SOI and Service Area boundaries and does not involve any physical activity.								
	Agency ct Person: Lau	rie Sales		Area Code/Telepho	ne/Extension:	(559) 449	9-2700	

Date Received for filing at OPR:_

Yes

Title: Asst to the Secretary

No

If filed by applicant:

Signature

1. Attach certified document of exemption finding.

Signed by Lead Agency

Authority cited: Sections 21083 and 21110, Public Resources Code.

Reference: Sections 21108, 21152, and 21152.1, Public Resources Code.

2. Has a Notice of Exemption been filed by the public agency approving the project?

Signed by Applicant

Please attach Landowner Consent Forms

Please attach Master Service Plan or Site Specific Service Plan

Service Plan Worksheet

Applicant local agency name: Raisin City Water District

Project size and location: The Project would increase RCWD's SOI by 40,510 acres and its service area by 68,916 acres. The Project area is generally bounded by the San Joaquin River to the north, Kerman, Easton, and Caruthers to the east, Conejo Avenue to the south, and Tranquility and San Joaquin to the west. Approved entitlements (i.e., tentative map, site plan review): N/A

Introduction and Purpose

LAFCo requires that when a proposal for a change of organization or reorganization is submitted, the applicant shall submit a plan for providing services within the affected territory. This service plan will include information required by Government Code section 56653 and is subject to review pursuant to Fresno LAFCo Standards, Policies, and Procedures section 400. Information included in the service plan shall include:

- Enumeration and description of the services to be extended to the affected territory;
- Level and range of services to be extended;
- Indication of when services can feasibly be extended to the affected territory;
- Indication of any improvement of structures, roads, sewer or water facilities, or other conditions necessary to provide services;
- Information on how services will be financed.

A service plan is necessary for a complete application. A service plan identifies how newly annexed territory will be served and by what agency. It provides the basis for the Fresno Local Agency Formation Commission's (LAFCo) California Environmental Quality Act (CEQA) determination and subsequent determination and action on the requested change of organization or reorganization. As an information document, the service plan will be distributed by LAFCo with the proposal's request for comments. As a public document, a service plan is also available to property owners, other local agencies, and interested parties who may have plans or proposals underway in the immediate vicinity of a proposed change of organization or reorganization.

In order to complete the Service Plan Worksheet, you should be familiar with the following:

- Agency utilities and service system levels;
- Agency public services police, fire, parks, schools, etc.;
- Agency finances annual budget process, audited financial statements, grant funding opportunities, rate or fee schedule;
- Any supportive information referenced in the questionnaire; and
- The location of any Disadvantaged Unincorporated Community (DUC) within 300 feet of the affected territory.

Project Description

Provide information regarding the location and size of the territory to be served, specific information or circumstances, and description of agency's actions relating to the proposal.

The Project consists of a request to Fresno LAFCo to expand the RCWD SOI by 40,510 acres and its service area by 68,916 acres. The Project would make the RCWD SOI and service area coterminous with the McMullin Area Groundwater Sustainability Agency boundary. This would allow the annexed land to receive services from RCWD. RCWD currently provides its landowners with representation, advocacy and information services regarding Statewide water policy, water rights, new State legislation, and other issues affecting local agricultural irrigation.

Service Provider Description

For the following section, check all current/planned service providers to the territory. Indicate the name of the service provider next to the specific service. Utilize the Fresno LAFCo website to complete this section. The maps page (click here) will determine other agencies that provide different services to individuals within your agency's service area. The MSR page (click here) provides Commission approved MSRs that elaborate on the services provided by each agency.

Current Service Providers:	Planned Service Providers:		
■ Domestic water Private wells	■ Domestic water Private Wells		
■ Wastewater collection Septic	Wastewater collection Septic		
Wastewater treatment	Wastewater treatment		
Streets	Streets		
Solid waste collection	Solid waste collection		
Fire protection FCFPD	Fire protection FCFPD		
Law enforcement County Sheriff	■ Law enforcement County Sheriff		
Parks and recreation	Parks and recreation		
Transit	Transit		
Storm drainage	Storm drainage		
Street lighting	Street lighting		
Schools	Schools		
Any other services – list and describe similar types of services provided to the territory.	Any other services – list and describe similar types of services provided to the territory.		

Fresno LAFCo Service Plan Worksheet Page 3 of 4

Please provide a service level description <u>for each checked service above</u>. Include type of infrastructure or public facilities, existing conditions, service capacity, and planned improvements.

Example:

• Wholesale water supply: The City of Smithville owns a public water system that has 4,000 customer connections. The City's water system has capacity to service 5,000 connections. The City's obtains its water resources from both surface water and groundwater pumping. The City has a contractual agreement with FID for 1,000 acre-feet of surface water annually delivered via Friant-Kern Canal. The City also annually pumps an estimated 7,600 acre-feet from its eight wells located throughout your agency limits. Well records for eight City wells indicate that groundwater levels have declined an average of 0.35 foot per year since 1960. Upon annexation, the City's water system is expanded consistent with the adopted water system standards.

Financial Information

Describe the agency's method to finance infrastructure and capital improvements.

- Property tax exchange agreement
- Service fees
- Development impact fees
- Community Facilities District
- State grant funding
- Special assessments

The District is primarily financed by annual property assessments charged to all landowners within the District. The District collects an annual land assessment of \$0.75 per acre with a minimum assessment of \$2 per parcel. According to the District, annual land assessments are collected by the District and are used to provide indirect services through cooperative agreements with other local agencies. The District uses funding from land assessments to administer District operations, fund the development of future District recharge projects, conduct groundwater studies, and advocate and represent landowners within the District. The District does not presently charge fees for any of these services outside of its assessments.

In addition, the District applies for grant funding through the State when applicable.

Additional Supporting Information

Please provide any additional relevant information you believe may help LAFCo describe services and improvements for land proposed to be annexed, reorganized, or detached.

• Sustainable Groundwater Management Act (SGMA) of 2014, agency's interaction with local Groundwater Sustainability Agencies (GSA)

The District is a participating member of the McMullin Area Groundwater Sustainability Agency (MAGSA) pursuant to SGMA. MAGSA was formed as a Joint Powers Authority that is comprised of the County of Fresno, RCWD, and the Mid-Valley Water District. The MAGSA Board is the governing and legislative body for the McMullin Area Groundwater Sustainability Area and two members represent the RCWD area. The proposed annexation and SOI amendment would make the District's service area and SOI coterminous with the boundaries of MAGSA.

The District's primary objective is to represent the interests of District landowners and work to achieve groundwater sustainability in the Lower Kings Basin of Fresno County.

RAISIN CITY WATER DISTRICT SERVICE PLAN WORKSHEET

DOMESTIC WATER:

The subject properties are currently served by private domestic and irrigation wells. Each landowner is responsible for providing their own water via groundwater wells.

The District is a member of the McMullin Area Groundwater Sustainability Agency (MAGSA). In accordance with the Sustainable Groundwater Management Act (SGMA), GSAs located in areas in critical overdraft are required to adopt Groundwater Sustainability Plans by 2020. The proposed SOI amendment and annexation would make RCWD's SOI and service area coterminous with the boundaries of MAGSA. The proposal would allow the annexed land to receive services from RCWD. RCWD currently provides its landowners with representation, advocacy and information services regarding Statewide water policy, water rights, new State legislation, and other issues affecting local agricultural irrigation.

its landowners with representation, advocacy a Statewide water policy, water rights, new State legisl agricultural irrigation.								
WASTEWATER COLLECTION:								
N/A								
WASTEWATER TREATMENT:								

STREETS:

N/A

N/A

SOLID WASTE COLLECTION:

N/A

FIRE PROTECTION AND LAW ENFORCEMENT:

The subject area is currently provided service by the Fresno County Sheriff's Department and Fresno County Fire Protection District. No change would be made.

PARKS AND RECREATION:

N/A

STORM DRAINAGE:

N/A

STREET LIGHTING:

N/A

SCHOOLS:

N/A